



Historic Building/Feature

- 1. Pico House, 1870 (C2)
- 2. Bradbury Building, 1893 (C3)
- 3. Grand Central Market, 1897 (B3)
- 4. Angeles Flight, 1901 (B3)
- 5. Palace Theatre, 1911 (B4)
- 6. Biltmore Hotel, 1923 (B3)
- 7. Los Angeles Central Library, 1926 (B3)
- 8. Orpheum Theatre, 1926 (B4)
- 9. Fine Arts Building, 1927 (B3)
- 10. Oviatt Building, 1927 (B3)
- 11. City Hall, 1928 (C2)
- 12. One Bunker Hill, 1931 (B3)
- 13. Union Station, 1938 (C1)
- 14. L.A. Athletic Club, 1938 (B4)



Museums & Cultural Site



- 1. Chinatown (B1)
- 2. Little Tokyo (C3)
- 3. Chinese Cultural Center (B1)
- 4. Japanese American National Museum (C2)
- 5. Japanese American Cultural & Community Center (C3)
- 6. Olvera Street El Pueblo de Los Angeles (C1)
- 7. Art District (D2)
- 8. Museum of Contemporary Art (MOCA) (B3)
- 9. Geffen Contemporary (C2)
- 10. Music Center of Los Angeles (B2)



Green Businesses

- 1. L.A. Dept. of Water & Power/Green LA (B2)
- 2. American Apparel (D4)
- 3. FlexCar (A1, A2, A3, B2, C1)
- 4. Wilshire Grand Hotel (A4)
- 5. Libros Revolucion Book Store (B4)
- 6. L.A. County Bicycle Coalition (C4)
- 7. L.A. Conservancy (B3)
- 8. Southern California Gas Company (B3)



Garden & Parks

- 1. Maguire Gardens @ Central Library Park (B3)
- 2. Pershing Square (B3)
- 3. Biddy Mason Park (C3)
- 4. California Plaza Watercourt (B3)
- 5. Bunker Hill/Angels Flight (B3)
- 6. New Otani Hotel Garden (C3) Disney Hall Roof Garden (B2)
- James Irvine Garden @ the Japanese American
- Cultural & Community Center (C3)
- 9. Grand Hope Park (B4) 10. City Hall Grounds (C2)
- 11. Civic Center Mall (B2)
- 12. The Cathedral Olive Garden (B2)



Farmers' Markets

- 1. Grand Central Market; Mon-Su, 9am to 6pm (B3)
- 2. L.A. Flower Market; Mon-Sa, 8am to Noon (C4)
- 3. The City Market of Los Angeles (C4)
- 4. Little Tokyo/Art District Market; Sat, 9am to 3pm (C3)
- 5. L.A. Downtown Market; Wed., 11:30am to 2pm (B3)
- 6. L.A. 7th & Fig. Market; Th, Fri, & Sat, 10am to 4pm (A4)
- 7. Chinatown Market; Thurs. 2pm to 6pm (B1)




Vegetarian/Natural Cafe

- 1. Ciudad (A3)
- 2. Healthy Winner (B3)
- 3. The Standard (B3) 4. Tierra Cafe (B4)
- 5. Water Grill (B3)
- 6. Organic To Go (B3)
- 7. Lost Souls Cafe (C3) 8. Philippe The Original (historic)
- 9. The Panty (historic)



Eco/LEED/Reuse Buildings

- 1. CalTrans Headquarters (C2)
- 2. Elleven, Evo, & Luma Condos (B5)
- 3. Flower Street Lofts, Reuse (B5)
- 4. Sky Lofts, Reuse (B4)
- 5. Eastern Columbia Lofts, Reuse (B4)
- 6. Pegasus Apartments, Reuse (B3)
- 7. Figueroa South Condos
- 8. Mill Street Lofts (Art District)



locations in downtown Los Angeles



Los Angeles Metro Green Map

Green Map is a map that locates and promotes sustainable urban features, both natural and man-made. All over the world, cities and towns are being Green Mapped using the globally shared, award winning icons used on this map. See them all at greenmap.org.

The Los Angeles Metro Green Map focuses on the immediate downtown area and contiguous transit stops in the second largest populated city in the U.S.

Businesses & organizations identified on this map are listed because they provide products and services within the downtown area of Los Angeles that are consistent with sustainable principals. AIA-LA COTE does not endorse any of the products or businesses listed. All information is for reference purposes only. LA Metro Green Map on-line at www.aialosangeles.org.

Committee on the Environment (COTE-LA) Christine S.E. Magar, Chair, Greenform.net

COTE-LA Green Map Task Force

Zohra Akhter, LAcity.org Karen Bragg, Richardmeier.com Victoria Dolsen, RNLdesign.com Cheryl Jacobs, Perkinswill.com Dimitris Klapsis, Tortigallas.com Gabrielle Nemark, Swamppink.com Scott Perry, Ecotechdesign.com Cynthia Phakos, Koffkaphakos.com Katrina Rosa, Hdrgreen.com Michael Rosen, Greenstudioarchitecture.com Tracy Stone, Tracystonearchitect.com

Special thanks to:

Graphic Design: Nick Groh Impact Design Associates; www.impactda.com

Printing Sponsor: Southern California Gas Company San Diego Gas & Electric



Copyright 2006, AIA-LA





Printed on recycled paper







Light Rail & Public Transit

LA Metro Red-Line (Station Stops)

- Union Station/Gateway Transit Center MTA, Amtrak, MetroLink, LAX Flyaway Bus, Olvera St., Pico House, Avila Adobe, Philippe The Original

Little Tokyo, Music Center, LA City Hall, CalTrans Bldg., Museum of Contemporary Art, Our Lady of Angeles Cathedral

Pershing Square

L.A Public Library, Theater District, Grand Central Market, Bradbury Bldg., Biltmore Hotel, Bunker Hill, MOCA • 7th Street/Metro Center

- 7th & Fig., Fine Arts Building, LA Convention Center, Staples Center
- Westlake/MacArthur Park- MacArthur Park
- Wilshire/Vermont Wilshire Center Condos, LEED
- Wilshire/Normandie Chapman Market
- Wilshire/Western Wiltern Theater
- Vermont/Santa Monica L. A. City College, LEED
- Vermont/Sunset Barnsdale Park, Eco Village
- Hollywood/Western Griffith Park (Bike Path)

LA Metro Gold-Line (Station Stops)

- Cornfield, Elysian Park/Dodger Stadium,
- Lincoln Heights/Cypress Park Animal Shelter, LEED
- Heritage Square/Arroyo

Arroyo Seco Park, Lummis House & Drought Resistant Demonstration Garden, Southwest Museum & Casa De Adobe, Debs Park-Audubon

• Highland Park Arroyo Seco Park, Cinnamon Vegetarian

Restaurant, Highland Park Library, Mud Puppy Café

S. Pasadena Library Garden, Morro Bay Fig Tree

Castle Green Central Park, Del Mar Mixed-Use

• Memorial Park - Holly Street Village Mixed-Use

LA Metro Blue-Line

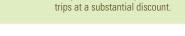
- 7th Street/Metro Center
- Grand Avenue Grand Olympic Auditorium, LA Trade Tech College
- Watts Towers, FDR Park, Watkins Park

Aquarium of the Pacific (Passport Shuttle)

www.ladottransit.com Dash: Let DASH Downtown take you anywhere you

Get there comfortably, safely and efficiently. LADOT City Ride: Senior and mobility impaired citizens

can purchase Metro passes, taxi rides, and/or dial-a-ride





- 1. Little Tokyo; www.visitlittletokyo.com
- 2. LA Conservancy Walking Tours; www. laconservancy.org Historic Core, Broadway Historic Theatre District
- Art Deco, Historic Spring Street, Union Station 3. Downtown Art Walk; www.downtownartwalk.com

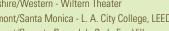


Solar Energy

- 1. Los Angeles Convention Center ((A1) 200 kW PV Array
- 2. Cherry Street Parking Structure (A1) 220 kW PV Array
- 3. John Ferarro Building of the LADWP (A1) 150 kW PV Array



- 2. Salmon Run, Christopher Keene, 1982 (A3)
- 4. Poet's Walk, 1989 (A4)
- 5. Zanja Madre, Andrew Leicester, 1992 (A4)
- Eugene Sturman, 1985 (B4)
- 9. The New World, Tom Otterness, 1991 (C2)



• North Hollywood - Amelia Earhart Park

• Union Station/Gateway Plaza

- China Town Angels Flight
- 110 Freeway: Arroyo Seco Parkway Scenic Byway Southwest Museum
- Society, Sycamore Grove Park
- Arroyo Seco Park, Buster's Organic Coffee, Farmers' Market (Th 4p-8), Firefily Bistro,
- Art Center, South Campus, LEED · Del Mar
- Sierra Madre Villa Mixed-Use
- Pico/Chick Hearn Station LA Convention Center, Staples Center, Fashion District (FIDM)
- Vernon South Farm, Uni-Solar PV Plant • 103rd Street
- Imperial/Wilmington/Rosa Parks Transfer to Green Line to LAX (use LAX Shuttle) · First Street
- Del Amo L.A. River Walk

Los Angeles Dept. of Transportation (LADOT)

need to go in Downtown Los Angeles. LADOT Comuter Express: Leave the driving to us.



Walking Tours



Art Spot/Public Plaza

- 1. Aquarius, Jerome Kirk, 1969 (A3)
- 3. L.A. Prime Matter, Eric Orr, 1991 (A3)
- 6. Homage to Cabrillo Venetian Quadrant,
- 7. Clock Tower, Lawrence Halprin, 1993 (B4) 8. Dance Door, Robert Graham, 1978 (B2)
- 10. Triforium, Joseph Young, 1975 (C2)
- 11. Four Arches, Alexander Calder, 1975 (B3) 12. Native American Memorial, Johnny Bear Contreras, 2002 (B3)